FISCAL YEARS 2012-2015 TRANSPORTATION IMPROVEMENT PROGRAM (TIP) AMENDMENT PROJECT PROPOSALS

September 18, 2014 MPO Policy Board Meeting, 11:30 A.M.

September 16, 2014 TCC Advisory Meeting, 10:00 A.M.

September 16, 2014 CAC Advisory Meeting, 2:00 P.M.

Meeting #6 in FY-2014

TIP Project Number: **IM-11-AM** Sponsor: **State of Alabama**

State Project Code: 100062242

100062244

100062245

Functional Classification: Interstate

Bicycle and Pedestrian Plan - Bicycles: No Pedestrian: No

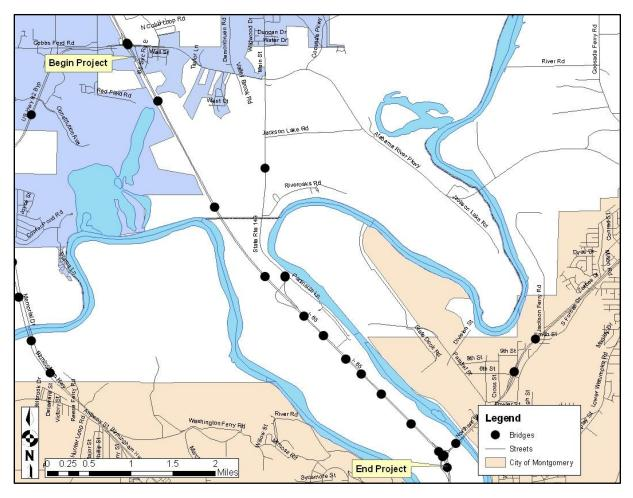
Location: Bridge Repair on I-65 southbound (relief bridges 1, 2, 3, 4, 5, 6, 7, 8, and 11) (includes girders, caps, and bearing pads)

Project Description: Bridge Repair on I-65 southbound (relief bridges 1, 2, 3, 4, 5, 6, 7, 8, and 11) (includes girders, caps, and bearing pads)

Distance: **4.32 miles**

Funding Source: Interstate Maintenance (IM) Funds

FEDERAL		PROJECT				
PROJECT	PROJECT	START	FISCAL	FEDERAL	STATE	TOTAL
NUMBER:	SCOPE:	DATE:	YEAR	FUNDS:	MATCH:	FUNDS:
IM-1065()	PE	8/1/2014	FY14	\$18,000	\$2,000	\$20,000
IM-1065()	PE	8/1/2014	FY14	\$18,000	\$2,000	\$20,000
IM-1065()	PE	8/1/2014	FY14	\$18,000	\$2,000	\$20,000



TIP Project Number: IM-11-AM

TIP Project Number: EC-15-AM Sponsor: Elmore Co Comm State Project

State Project Code: 100059830

Functional Classification: Collector

Bicycle and Pedestrian Plan - Bicycles: No Pedestrian: No

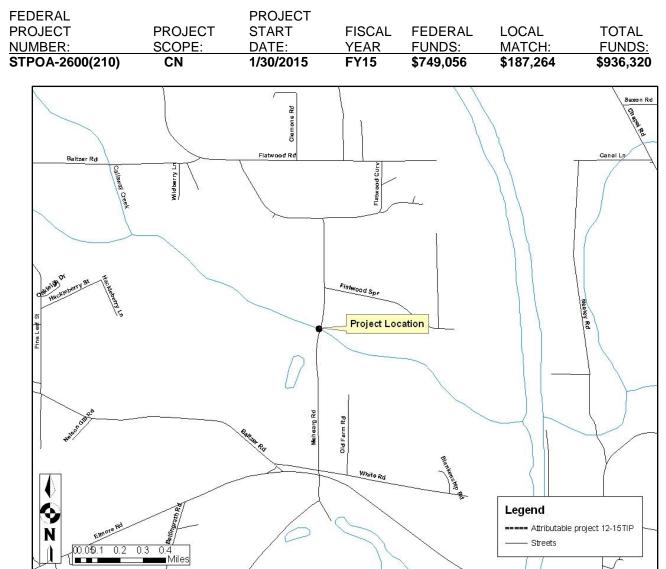
Location: Bridge Replacement on CR-79 (Mehearg Road) over Callaway Creek BIN#7575

Project Description: Bridge Replacement on CR-79 (Mehearg Road) over Callaway Creek

BIN#7575

Distance:

Funding Source: Surface Transportation Program Other Area (STPOA) Funds



TIP Project Number: EC-15-AM

TIP Project Number: M-30-AM Sponsor: City of Montgomery State Project Code: 100054282

Functional Classification: N/A

Bicycle and Pedestrian Plan - Bicycles: Yes Pedestrian: Yes

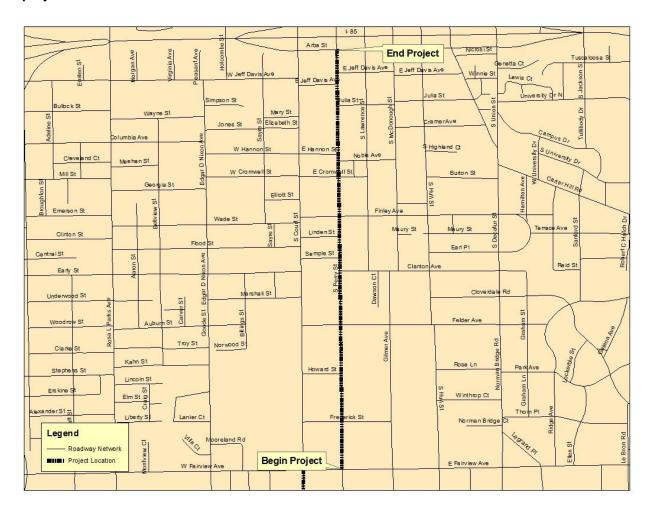
Location: South Perry St from Fairview Ave to Arba St

Project Description: Resurface South Perry St from Fairview Drive to Arba St

Distance: 1 mile

Funding Source: Surface Transportation Program Other Area (STPOA) Funds

FEDERAL		PROJECT				
PROJECT	PROJECT	START	FISCAL	FEDERAL	STATE	TOTAL
NUMBER:	SCOPE:	DATE:	YEAR	FUNDS:	MATCH:	FUNDS:
STPOA-7716()	CN	9/26/14	FY15	\$1,124,864	\$281,216	\$1,406,080
This project will be r	noved from FY-	14 to FY-2018.				



TIP Project Number: M-30-AM

TIP Project Number: M-31-AM Sponsor: City of Montgomery State Project Code: 100059726

Functional Classification: Arterial

Bicycle and Pedestrian Plan - Bicycles: Yes Pedestrian: Yes

Location: East Fairview Ave from S. Court St to Cloverdale Rd

Project Description: Resurface to include curb and gutter, inlet conversion, traffic stripe and

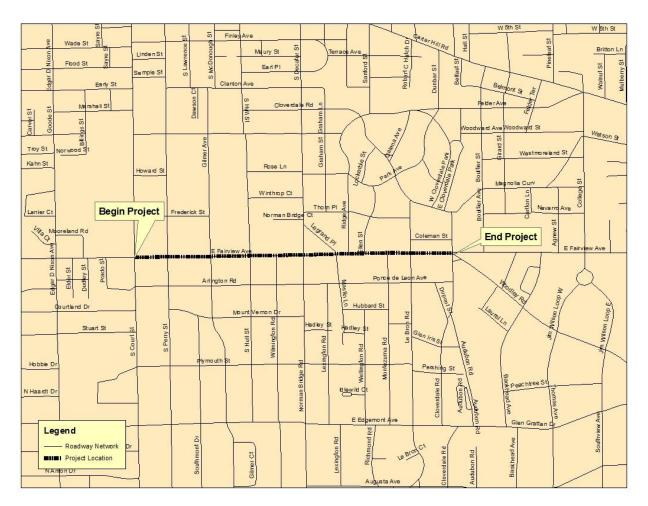
sidewalks on East Fairview Ave from S. Court St to Cloverdale Rd

Distance: 1 mile

Funding Source: Surface Transportation Program Other Area (STPOA) Funds

FEDERAL		PROJECT				
PROJECT	PROJECT	START	FISCAL	FEDERAL	LOCAL	TOTAL
NUMBER:	SCOPE:	DATE:	YEAR	FUNDS:	MATCH:	FUNDS:
STPOA-7730()	UT	2/1/14	FY14	\$80,000	\$20,000	\$100,000
This project will be	moved from EV	14 to EV_2019				

This project will be moved from FY-14 to FY-2018.



TIP Project Number: M-31-AM

TIP Project Number: M-32-AM Sponsor: City of Montgomery State Project Code: 100060098

Functional Classification: Various

Bicycle and Pedestrian Plan - Bicycles: Yes Pedestrian: Yes

Location: Bridge Painting on Airbase Blvd, Maxwell AFB, Wetumpka Rd, and Madison Ave within

the City of Montgomery

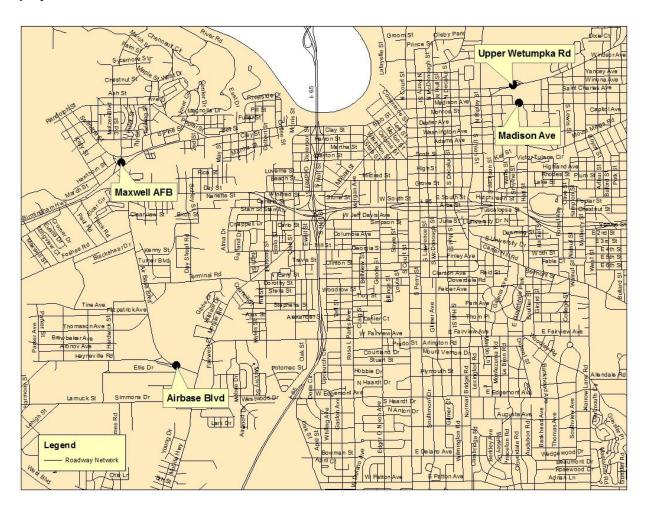
Project Description: Bridge Painting on Airbase Blvd, Maxwell AFB, Wetumpka Rd, and Madison

Ave in the City of Montgomery

Distance: N/A

Funding Source: Surface Transportation Program Other Area (STPOA) Funds

FEDERAL		PROJECT				
PROJECT	PROJECT	START	FISCAL	FEDERAL	LOCAL	TOTAL
NUMBER:	SCOPE:	DATE:	YEAR	FUNDS:	MATCH:	FUNDS:
STPOA-5113()	CN	9/26/14	FY14	\$200,000	\$50,000	\$250,000
This project will be	moved from FY-	-14 to FY-2018.				



TIP Project Number: M-32-AM

TIP Project Number: M-33-AM Sponsor: City of Montgomery State Project Code: 100054275

Functional Classification: Collector

Bicycle and Pedestrian Plan - Bicycles: Yes Pedestrian: Yes

Location: S. Court St from Fairview Ave to Southern Blvd

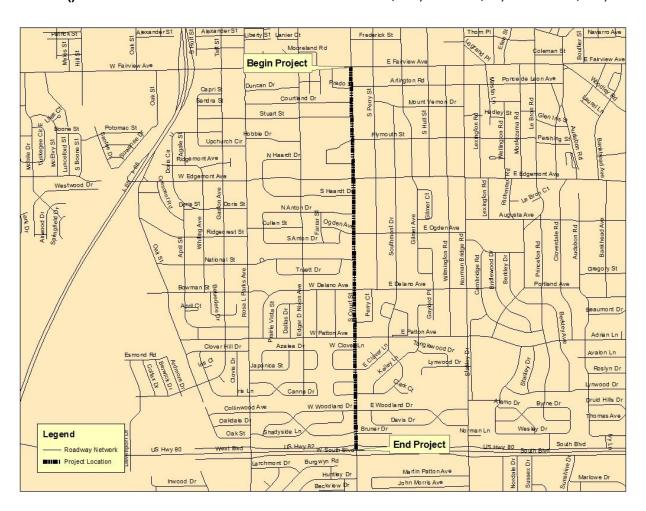
Project Description: Resurface, improve drainage, traffic signals, and sidewalks on S. Court St

from Fairview Ave to Southern Blvd

Distance: 1.72 miles

Funding Source: Surface Transportation Program Other Area (STPOA) Funds

FEDERAL		PROJECT				
PROJECT	PROJECT	START	FISCAL	FEDERAL	LOCAL	TOTAL
NUMBER:	SCOPE:	DATE:	YEAR	FUNDS:	MATCH:	FUNDS:
STPOA-7729()	RW	Authorized	FY14	\$144,972	\$36,394	\$181,216



TIP Project Number: M-33-AM

TIP Project Number: M-34-AM Sponsor: City of Montgomery State Project Code: 1000*****

Functional Classification: Arterial

Bicycle and Pedestrian Plan - Bicycles: Yes Pedestrian: Yes

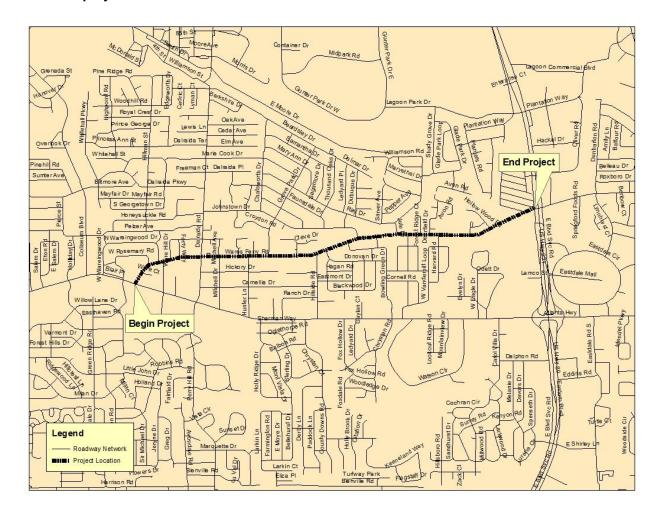
Location: Wares Ferry Rd from Atlanta Highway to Eastern Blvd

Project Description: Resurface Wares Ferry Rd from Atlanta Highway to Eastern Blvd

Distance: 2.53 miles

Funding Source: Surface Transportation Program Other Area (STPOA) Funds

FEDERAL		PROJECT				
PROJECT	PROJECT	START	FISCAL	FEDERAL	LOCAL	TOTAL
NUMBER:	SCOPE:	DATE:	YEAR	FUNDS:	MATCH:	FUNDS:
STPOA()	PE	9/1/14	FY14	\$80,000	\$20,000	\$100,000
This is a new project.						



TIP Project Number: M-34-AM

TIP Project Number: M-35-AM Sponsor: City of Montgomery State Project Code: 1000*****

Functional Classification: Arterial

Bicycle and Pedestrian Plan - Bicycles: Yes Pedestrian: Yes

Location: Southeast Property of Perry Hill Road and Atlanta Highway (Old Flips Restaurant)

Project Description: Stand Alone advance protective purchase of property for the benefit of the

resurfacing of Perry Hill Road Phase II Project

Distance: N/A

Funding Source: Surface Transportation Program Other Area (STPOA) Funds

FEDERAL		PROJECT				
PROJECT	PROJECT	START	FISCAL	FEDERAL	LOCAL	TOTAL
NUMBER:	SCOPE:	DATE:	YEAR	FUNDS:	MATCH:	FUNDS:
STPOA()	PE	9/1/14	FY14	\$480,000	\$120,000	\$600,000
This is a new projec	+					



TIP Project Number: M-35-AM

TIP Project Number: M-36-AM Sponsor: City of Montgomery State Project Code: 100054984

Functional Classification: Arterial

Bicycle and Pedestrian Plan - Bicycles: Yes Pedestrian: Yes

Location: Madison Ave from Ripley Street to N Court St.

Project Description: Resurface Various Streets in Downtown Montgomery Central Business

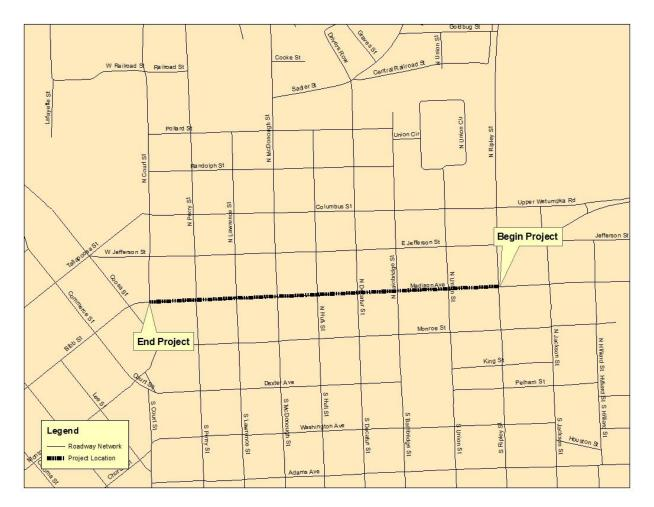
District

Distance: .63 miles

Funding Source: Surface Transportation Program Other Area (STPOA) Funds

STPOA()	CN	Completed	FY14	\$3,476,658	\$866,914	\$4,334,573
NUMBER:	SCOPE:	DATE:	YEAR	FUNDS:	MATCH:	FUNDS:
PROJECT	PROJECT	START	FISCAL	FEDERAL	LOCAL	TOTAL
FEDERAL		PROJECT				

This project is for a cost increase due to final cost overruns. Amount of increase is \$603,313 of which \$482,650 is federal and \$120,663 is local match.



TIP Project Number: M-36-AM

TIP Project Number: M-37-AM Sponsor: City of Montgomery State Project Code: 100054285

Functional Classification: Arterial

Bicycle and Pedestrian Plan - Bicycles: Yes Pedestrian: Yes

Location: W Fairview Ave from S Court St to I-65

Project Description: Resurface W Fairview Ave from S Court St to I-65

Distance: 3.4 miles

Funding Source: Surface Transportation Program Other Area (STPOA) Funds

STPOA-7716()	CN	Authorized	FY14	\$1,901,336	\$475,334	\$2,376,671
NUMBER:	SCOPE:	DATE:	YEAR	FUNDS:	MATCH:	FUNDS:
PROJECT	PROJECT	START	FISCAL	FEDERAL	LOCAL	TOTAL
FEDERAL		PROJECT				

This project is for a cost increase due to increased construction costs. Total amount of increase is \$548,767 of which \$439,013 is federal and \$109,754 is local match.



TIP Project Number: W-3-AM Sponsor: City of Wetumpka

State Project Code: 100056090

Functional Classification: Collector

Bicycle and Pedestrian Plan - Bicycles: Yes Pedestrian: Yes

Location: S Main St from East Bridge St to US-231 (SR-9)

Project Description: Resurface, sidewalk improvements, landscaping and decorative lighting

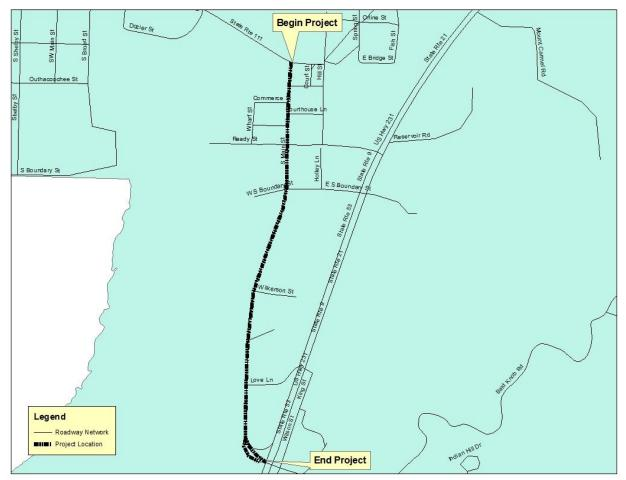
fixtures on S Main St from East Bridge St to US-231 (SR-9)

Distance: 1.4 miles

Funding Source: Surface Transportation Program Other Area (STPOA) Funds

STPOA-CN11()	CN		FY15	\$400.000	\$100,000	\$500,000
NUMBER:	SCOPE:	DATE:	YEAR	FUNDS:	MATCH:	FUNDS:
PROJECT	PROJECT	START	FISCAL	FEDERAL	LOCAL	TOTAL
FEDERAL		PROJECT				

This proposal is to split project #100056090 into two (2) separate CN projects. The additional projects are is located below.



TIP Project Number: W-4-AM Sponsor: City of Wetumpka

State Project Code: 1000*****

Functional Classification: Arterial

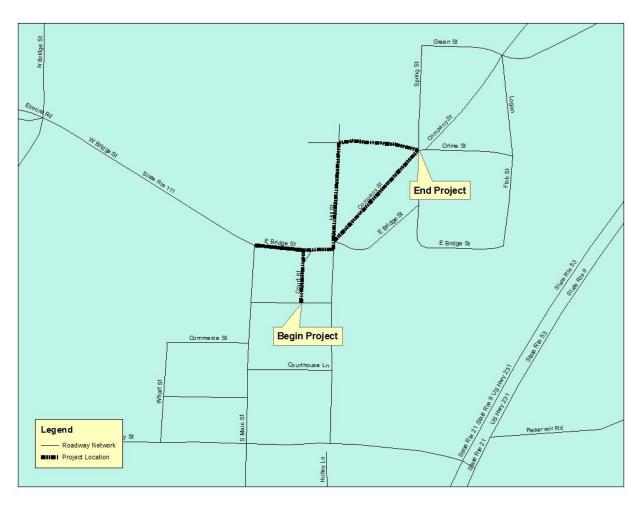
Bicycle and Pedestrian Plan - Bicycles: Yes Pedestrian: Yes

Location: Court St; E Bridge from S Main St to Hill St; Company St from Hill St to Orline St, Orline St from Company St to Hill St and on Hill St from Orline St to Company.

Project Description: Resurfacing only Court St; E bridge from S Main St to Hill St; Resurface, sidewalk improvements, landscaping and decorative lighting fixtures on Company St from Hill St to Orline St, Orline St from Company St to Hill St and on Hill St from Orline St to Company. Distance: .3 miles

Funding Source: Surface Transportation Program Other Area (STPOA) Funds

FEDERAL		PROJECT				
PROJECT	PROJECT	START	FISCAL	FEDERAL	LOCAL	TOTAL
NUMBER:	SCOPE:	DATE:	YEAR	FUNDS:	MATCH:	FUNDS:
STPOA()	CN	Authorized	FY14	\$385,926	\$96,481	\$482,408



TIP Project Number: W-4-AM