FISCAL YEARS 2024-2027 TRANSPORTATION IMPROVEMENT PROGRAM (TIP) AMENDMENT PROJECT PROPOSALS

January 18, 2024 MPO Policy Board Meeting, 11:30 A.M.

January 16, 2024 TAC Advisory Committee Meeting, 10:00 A.M.

January 16, 2024 CAC Advisory Committee Meeting, 2:00 P.M.

Meeting #2 in FY-2024

TIP Project Number: P-1-AM Sponsor: City of Prattville State Project Code:100077520 100077532

Functional Classification: Minor Arterial

Project Description: Resurface, widen, drainage and sidewalk improvements on Selma Hwy

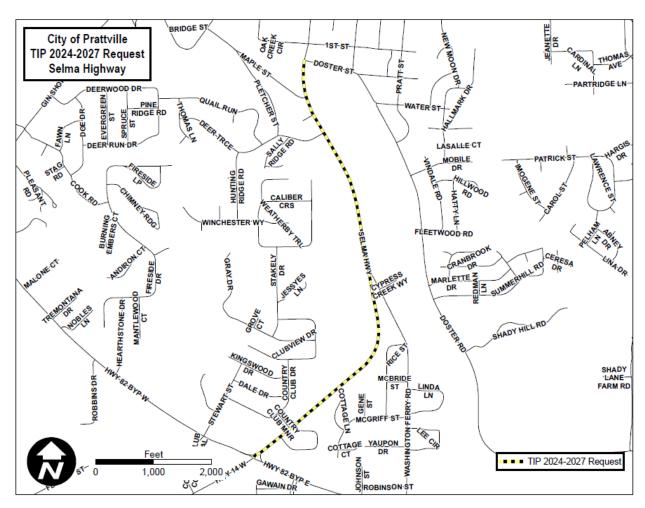
From Doster Rd to US-82

Distance: 1.5 miles

Funding Source: Surface Transportation Program Maintenance Funds (STPMN)

FEDERAL		PROJECT				
PROJECT	PROJECT	START	FISCAL	FEDERAL	LOCAL	TOTAL
CODE:	SCOPE:	DATE:	YEAR	FUNDS:	MATCH:	FUNDS:
STPMN	PE	4/1/26	2026	\$98,687	\$24,672	\$123,359
STPMN	CN	10/1/27	2027	\$800,000	\$200,000	\$1,000,000
			Total =	\$898,687	\$224,672	\$1,123,359

Proposed to Move Project Scopes Outside of FY-2024-2027 TIP to FY-2028 and FY-2029



TIP Project Number: P-2-AM Sponsor: City of Prattville State Project Code:100077508 100077519

Functional Classification: Minor Arterial

Project Description: Grade, drain, base, pave and sidewalk improvements on East Main St

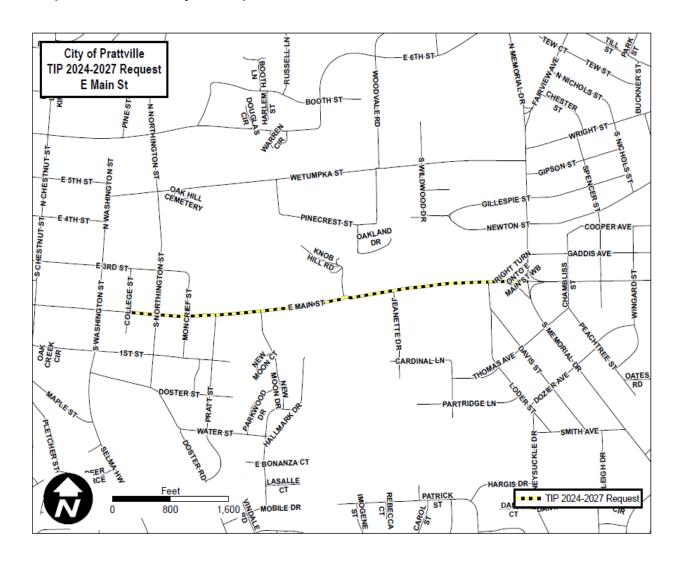
From College St to US-31/South Memorial Drive

Distance: 1.0 miles

Funding Source: Surface Transportation Program Maintenance Funds (STPMN)

FEDERAL		PROJECT				
PROJECT	PROJECT	START	FISCAL	FEDERAL	LOCAL	TOTAL
CODE:	SCOPE:	DATE:	YEAR	FUNDS:	MATCH:	FUNDS:
STPMN	PE	4/1/25	2025	\$186,718	\$46,679	\$233,398
STPMN	CN	11/1/26	2026	\$1,920,000	\$480,000	\$2,400,000
			Total =	\$2.106.718	\$526.679	\$2.633.398

Proposed to Move Project Scopes Outside of FY-2024-2027 TIP to FY-2028 and FY-2029



TIP Project Number: P-3-AM Sponsor: City of Prattville State Project Code:100063689

Functional Classification: Principal Arterial

Project Description: Widening to add turn lanes resurfacing and traffic signal

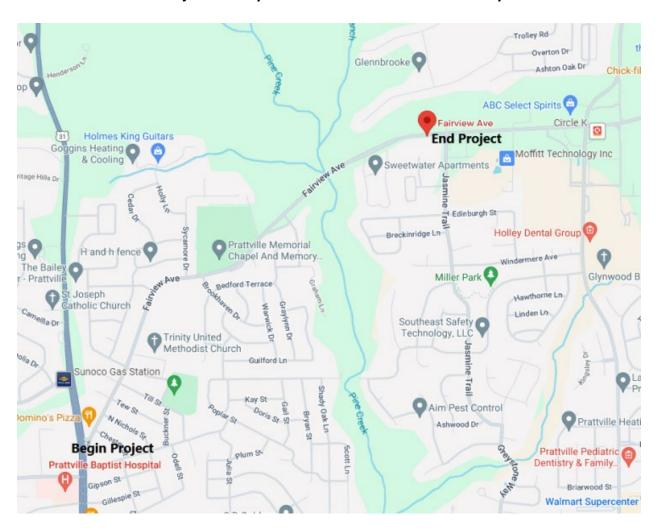
improvements on Fairview Ave from SR-3/US-31 to Jasmine Trail

Distance: 1.81 miles

Funding Source: Surface Transportation Program Maintenance Funds (STPMN)

STPMN	CN	4/26/24	2024	\$3,200,000	\$800,000	\$4,000,000
CODE:	SCOPE:	DATE:	YEAR	FUNDS:	MATCH:	FUNDS:
PROJECT	PROJECT	START	FISCAL	FEDERAL	LOCAL	TOTAL
FEDERAL		PROJECT				

Project being added into FY 2024-2027 TIP. Was intended to be carried-over from FY-2023 to FY-2024 but was not. Project is ready to be let to construction this fiscal year FY-2024.



TIP Project Number: **ST-5-AM** Sponsor: **State of Alabama** State Project Code:**100071923**

Functional Classification: Interstate

Project Description: Installation of ITS Devices to Provide Advanced Corridor Management

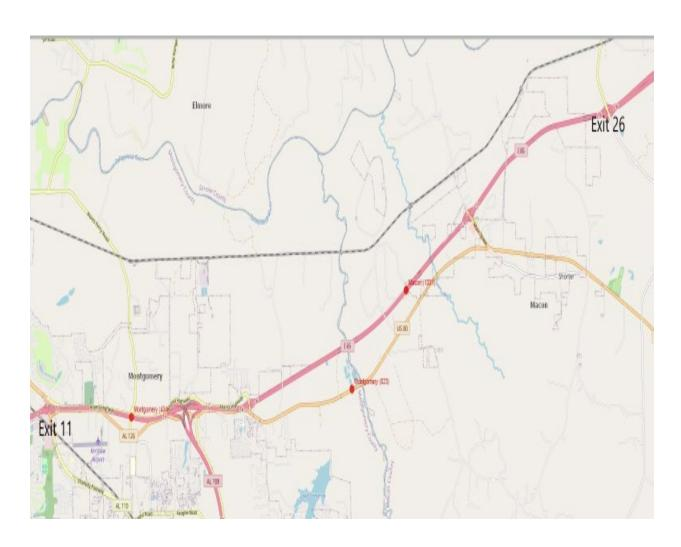
Along I-85 MP 11.00 (Exit 11) to MP 26 (Exit 26)

Distance: 15.0 miles

Funding Source: CRPAA

FEDERAL PROJECT

CRPAA 1085 () PE	2/1/24	2024	\$231.000	\$58.000	\$289.000
CODE:	SCOPE:	DATE:	YEAR	FUNDS:	MATCH:	FUNDS:
PROJECT	PROJECT	START	FISCAL	FEDERAL	STATE	TOTAL



TIP Project Number: ST-5-AM Sponsor: State of Alabama State Project Code:100075145

Functional Classification: Interstate

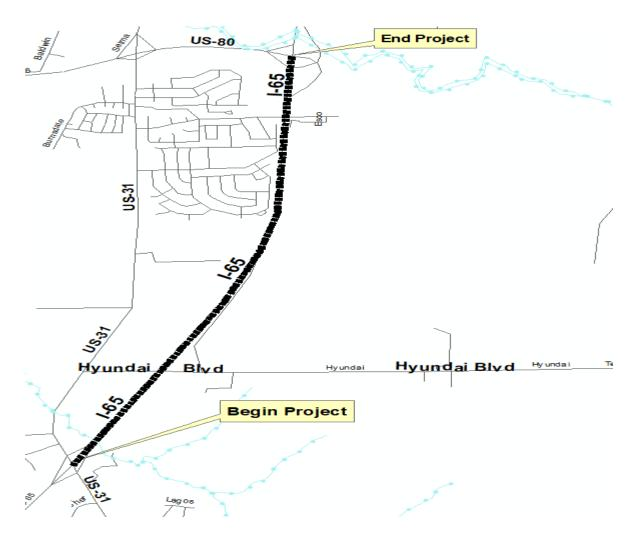
Project Description: Additional lanes on I-65 from Hope Hull (Exit 164) to Catoma Creek (Exit

167

Distance: 3.46 miles

Funding Source: National Highway System Funds (NHS)

NH	PF	2/1/24	2024	\$326 432	\$81 608	\$408 040
CODE:	SCOPE:	DATE:	YEAR	FUNDS:	MATCH:	FUNDS:
PROJECT	PROJECT	START	FISCAL	FEDERAL	STATE	TOTAL
FEDERAL		PROJECT				



TIP Project Number: M-1-AM Sponsor: City of Montgomery State Project Code:100077589

Functional Classification: Principal Arterial

Project Description: Resurface and traffic stripe Atlanta Hwy from Dunn Street to Perry Hill

Rd

Distance: 1.4 miles

Funding Source: Surface Transportation Program Maintenance Funds (STPMN)

STPMN	CN	10/1/26	2027	\$720,000	\$180,000	\$900,000
CODE:	SCOPE:	DATE:	YEAR	FUNDS:	MATCH:	FUNDS:
PROJECT	PROJECT	START	FISCAL	FEDERAL	LOCAL	TOTAL
FEDERAL		PROJECT				

Proposed to be moved outside of FY 2024-2027 TIP to FY-2028

