## FISCAL YEARS 2016-2019 TRANSPORTATION IMPROVEMENT PROGRAM (TIP) AMENDMENT PROJECT PROPOSALS

July 20, 2017 MPO Policy Board Meeting, 11:30 A.M.

July 13, 2017 TAC Advisory Meeting, 10:00 A.M.

July 18, 2017 CAC Advisory Meeting, 2:00 P.M.

Meeting #5 in FY-2017

TIP Project Number: BR-2-AM Sponsor: State of Alabama State Project Code: 100066728

Functional Classification: **Principal Arterial** Bicycle and Pedestrian Plan: **N** 

Location: SR-6 (US-82) (Prattville Bypass) over Pine Creek BIN #5805

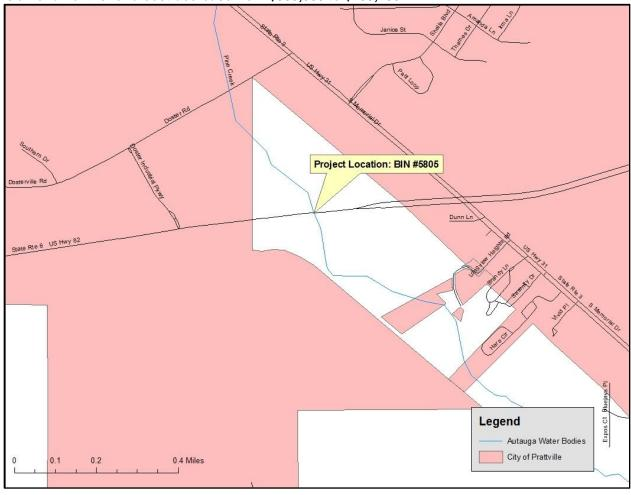
Project Description: Bridge Culvert Replacement on SR-6 (US-82)(Prattville Bypass) over Pine

**Creek BIN #5805** 

Distance: N/A Funding Source: State Bridge (BR) Funds

**PROJECT FEDERAL PROJECT PROJECT** TOTAL **START** FISCAL **FEDERAL** STATE NUMBER: SCOPE: DATE: **FUNDS:** MATCH: **FUNDS:** YEAR BR RW 6/1/2017 2017 \$156,080 \$39,020 \$195,100

\*This amendment is for a cost decrease from \$305,000 to \$195,100.\*



TIP Project Number: BR-2-AM

TIP Project Number: **EC-10-AM** Sponsor: **Elmore Co Comm** State Project Code: **100063720** 

Functional Classification: Collector Bicycle and Pedestrian Plan: N

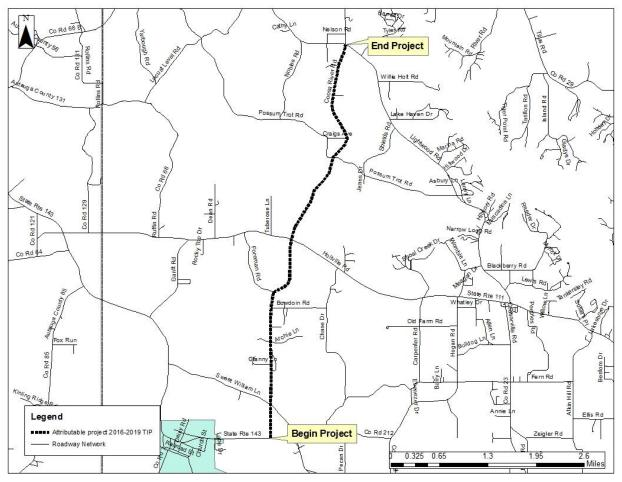
Location: Coosa River Rd from SR-143 to Lightwood Rd

Project Description: Resurface/Pavement Preservation on Coosa River Rd from SR-143 to Lightwood Rd

Distance: **3.3 miles** Funding Source: **Surface Transportation Program Montgomery (STPMN) Funds** 

STPMN-2615()	PE	10/1/2017	2018	\$4,000	\$1,000	\$5,000*	
NUMBER:	SCOPE:	DATE:	YEAR	FUNDS:	MATCH:	FUNDS:	
PROJECT	PROJECT	START	FISCAL	FEDERAL	LOCAL	TOTAL	
FEDERAL		PROJECT					

\*This PE is for State Support Services – Elmore Co will do plans in house, this fee is for ALDOT to check the plans.\*



TIP Project Number: EC-10-AM

TIP Project Number: **ST-9-AM** Sponsor: **State of Alabama** State Project Code: **100066612** 

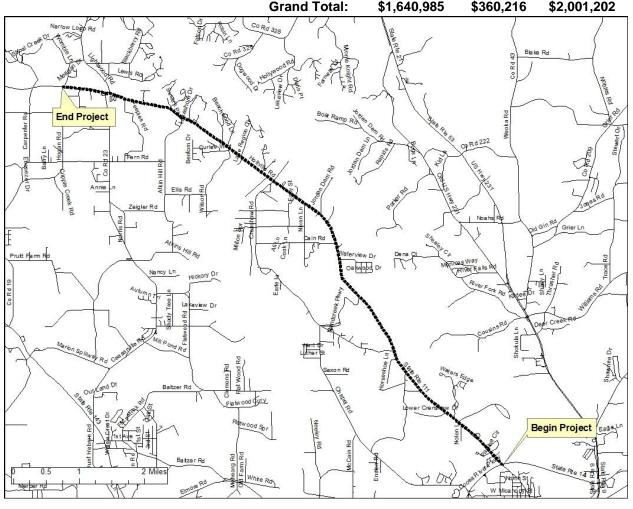
Functional Classification: Collector Bicycle and Pedestrian Plan: N

Location: SR-111 from SR-14 to Hogan Rd

Project Description: Resurface and 2' safety widening on SR-111 from SR-14 to Hogan Road

Distance: 9.39 miles Funding Source: Surface Transportation Program Any Area/Highway Safety Improvement (STPAA/HSIP) Funds

		C	d Tatal.	¢4 C40 00E	<b>#2CO 24C</b>	<b>¢2 004 202</b>
HSIP-0111(502)	FM	9/30/2017	2017 _	\$360,216	\$40,024	\$400,240
STPAA-0111(502)	FM	9/30/2017	2017	\$1,280,769	\$320,192	\$1,600,962
NUMBER:	SCOPE:	DATE:	YEAR	FUNDS:	MATCH:	FUNDS:
PROJECT	PROJECT	START	FISCAL	FEDERAL	STATE	TOTAL
FEDERAL		PROJECT				



TIP Project Number: ST-9-AM

TIP Project Number: EC-11-AM Sponsor: Elmore Co Comm State Project Code: 100063233

Functional Classification: Collector Bicycle and Pedestrian Plan: N

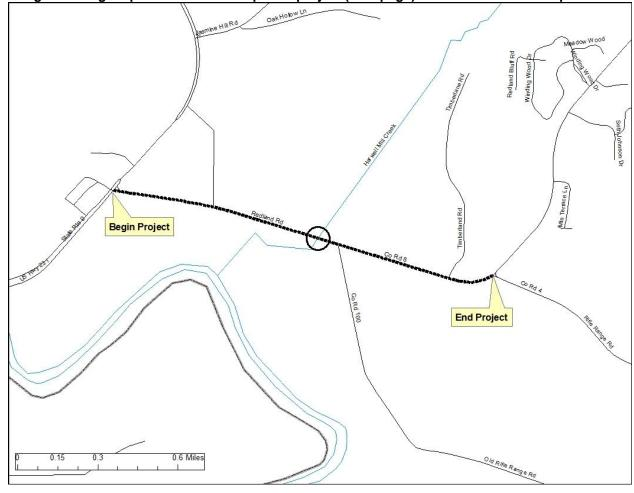
Location: CR-8 (Redland Rd) from SR-9 (US-231) to CR-4 (Rifle Range Rd) and Harwell Mill Creek (BIN #10936)

Project Description: Widening and resurfacing on CR-8 (Redland Rd) from SR-9 (US-231) to CR-4 (Rifle Range Rd) and widening with Bridge Replacement at Harwell Mill Creek (BIN #10936)

Distance: 1.48 miles Funding Source: Surface Transportation Program Montgomery (STPMN) Funds

FEDERAL		PROJECT				
PROJECT	PROJECT	START	FISCAL	FEDERAL	LOCAL	TOTAL
NUMBER:	SCOPE:	DATE:	YEAR	FUNDS:	MATCH:	FUNDS:
STPMN-2615()	CN	11/2/2018	2019	\$1,200,000	\$300,000	\$1,500,000
*ALDOT requested Flmore Co Comm split project #100063233 into two separate projects - one for the						

widening and bridge replacement and a separate project (next page) for the intersection improvements. \*



TIP Project Number: EC-11-AM

TIP Project Number: EC-12-AM Sponsor: Elmore Co Comm State Project Code: 1000

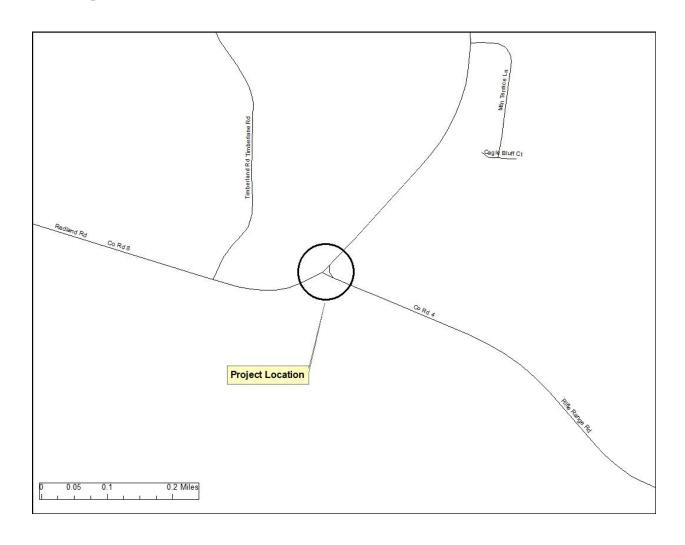
Functional Classification: Collector Bicycle and Pedestrian Plan: N

Location: Intersections of CR-8 (Redland Rd) and CR-4 (Rifle Range Rd)

Project Description: Widening and Resurfacing with Intersection Improvements at CR-8 (Redland Rd) and CR-4 (Rifle Range Rd)

Distance: N/A Funding Source: Surface Transportation Program Montgomery (STPMN) Funds

STPMN-2615()	CN	11/2/2018	2019	\$1,200,000	\$300,000	\$1.500.000
NUMBER:	SCOPE:	DATE:	YEAR	FUNDS:	MATCH:	FUNDS:
PROJECT	PROJECT	START	FISCAL	FEDERAL	LOCAL	TOTAL
FEDERAL		PROJECT				



TIP Project Number: EC-12-AM