FISCAL YEARS 2012-2015 TRANSPORTATION IMPROVEMENT PROGRAM (TIP) AMENDMENT PROJECT PROPOSALS

March 19, 2015 MPO Policy Board Meeting, 11:30 A.M.

March 17, 2015 TCC Advisory Meeting, 10:00 A.M.

March 17, 2015 CAC Advisory Meeting, 2:00 P.M.

Meeting #3 in FY-2015

TIP Project Number: IM-14-AM Sponsor: State of Alabama State Project Code: 100055190

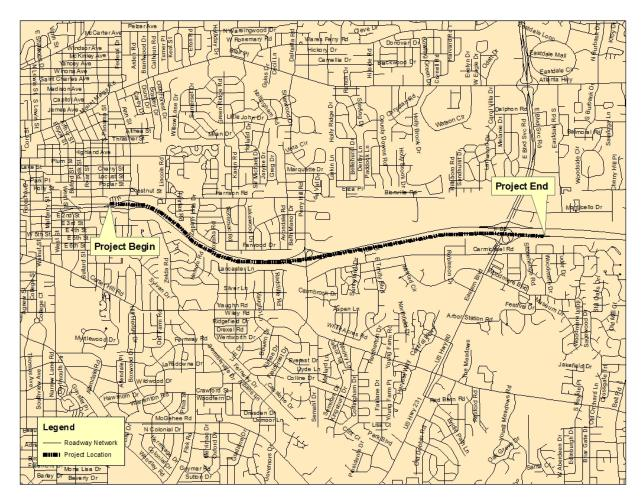
Functional Classification: Interstate Bicycle and Pedestrian Plan: N/A

Location: I-85 from just east of Ann St to just west of SR-8 (US-80) Eastern Blvd

Project Description: Resurface I-85 (both directions) from just east of Ann St (Exit 3) to just west of SR-8 (US-80) Eastern Blvd (Exit 6)

Distance: 2.80 miles Funding Source: Interstate Maintenance (IM) Funds

| FEDERAL | | PROJECT | | | | |
|-----------|---------|-----------|--------|-------------|-----------|-------------|
| PROJECT | PROJECT | START | FISCAL | FEDERAL | STATE | TOTAL |
| NUMBER: | SCOPE: | DATE: | YEAR | FUNDS: | MATCH: | FUNDS: |
| IM-1085() | CN | 6/26/2015 | FY15 | \$6,814,080 | \$757,120 | \$7,571,200 |



TIP Project Number: IM-14-AM

TIP Project Number: HSIP-1-AM Sponsor: FHWA State

State Project Code: 100063445

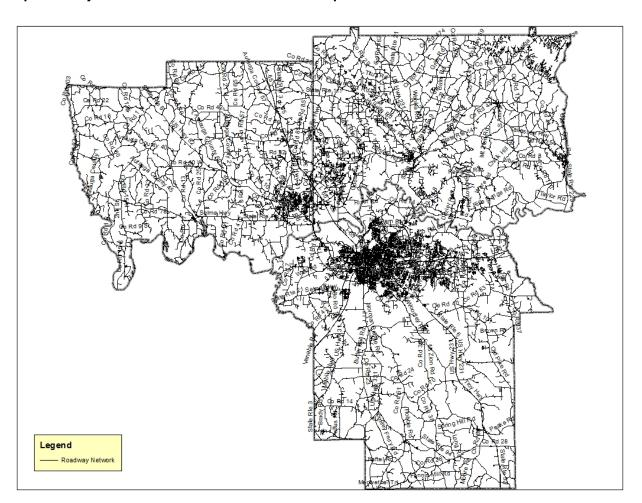
Functional Classification: N/A Bicycle and Pedestrian Plan: N/A

Location: Autauga, Lowndes, Montgomery, and Butler Counties

Project Description: Roadside hardware assessment pilot program for Autauga, Lowndes, Montgomery and Butler counties

Distance: 0.0 miles Funding Source: Highway Safety Improvement Program (HSIP) Funds

| FEDERAL | | PROJECT | | | | | | | |
|-------------------|--|----------|--------|-----------|--------|-----------|--|--|--|
| PROJECT | PROJECT | START | FISCAL | FEDERAL | STATE | TOTAL | | | |
| NUMBER: | SCOPE: | DATE: | YEAR | FUNDS: | MATCH: | FUNDS: | | | |
| HSIP-0115() | SP* | 3/1/2015 | FY15 | \$418,771 | \$0 | \$418,771 | | | |
| *SP=Special Proje | *SP=Special Project* Lowndes and Butler counties not pictured. | | | | | | | | |



TIP Project Number: EC-17-AM Sponsor: Elmore Co Comm State Project Code: 100062142

Functional Classification: **Collector** Bicycle Plan: **Yes** Pedestrian Plan: **Yes**

Location: Intersection of Coosada Parkway and Coosada Rd

Project Description: Intersection study at the Intersection of Coosada Parkway and Coosada Rd

Distance: 0.0 miles Funding Source: Surface Transportation Program Other Area (STPOA) Funds

| FEDERAL | | PROJECT | | | | | |
|--|---------|----------|--------|-----------|----------|-----------|--|
| PROJECT | PROJECT | START | FISCAL | FEDERAL | LOCAL | TOTAL | |
| NUMBER: | SCOPE: | DATE: | YEAR | FUNDS: | MATCH: | FUNDS: | |
| STPOA-UR14() | PE | 3/1/2015 | FY15 | \$124,800 | \$31,200 | \$156,000 | |
| *This project is proposed to be deleted and funds moved to the following project.* | | | | | | | |



TIP Project Number: EC-17-AM

TIP Project Number: EC-18-AM Sponsor: Elmore Co Comm State Project Code: 100057541

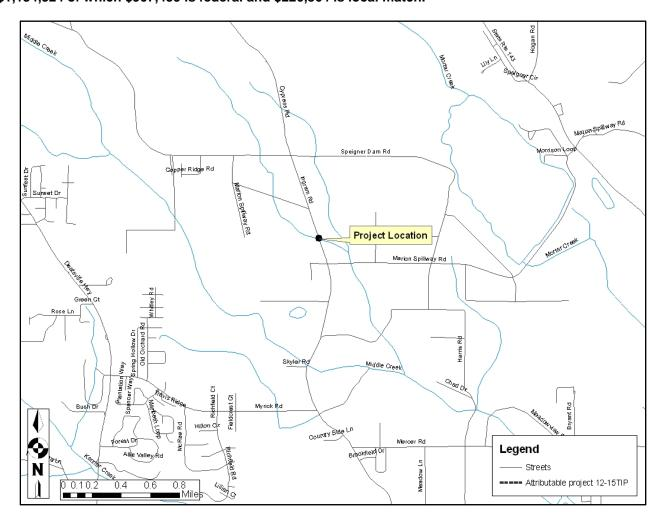
Functional Classification: Collector Bicycle Plan: Yes Pedestrian Plan: No

Location: Ingram Rd at Cotton Ford Creek (BIN# 7874)

Project Description: Bridge Replacement at Ingram Rd at Cotton Ford Creek (BIN# 7874)

Distance: 0.00 miles Funding Source: Surface Transportation Program Other Area (STPOA) Funds

| FEDERAL | | PROJECT | | | | | | |
|--|---------|-----------|--------|-------------|-----------|-------------|--|--|
| PROJECT | PROJECT | START | FISCAL | FEDERAL | LOCAL | TOTAL | | |
| NUMBER: | SCOPE: | DATE: | YEAR | FUNDS: | MATCH: | FUNDS: | | |
| STPOA 2640() | CN | 5/30/2015 | FY15 | \$2,124,675 | \$531,169 | \$2,655,844 | | |
| * This project is for a cost increase due to increased construction costs, the amount of increase is | | | | | | | | |
| \$1.134.324 of which \$907.459 is federal and \$226.864 is local match.* | | | | | | | | |



TIP Project Number: EC-19-AM Sponsor: Elmore Co Comm State Project Code: 100059830

Functional Classification: Collector Bicycle Plan: Yes Pedestrian Plan: No

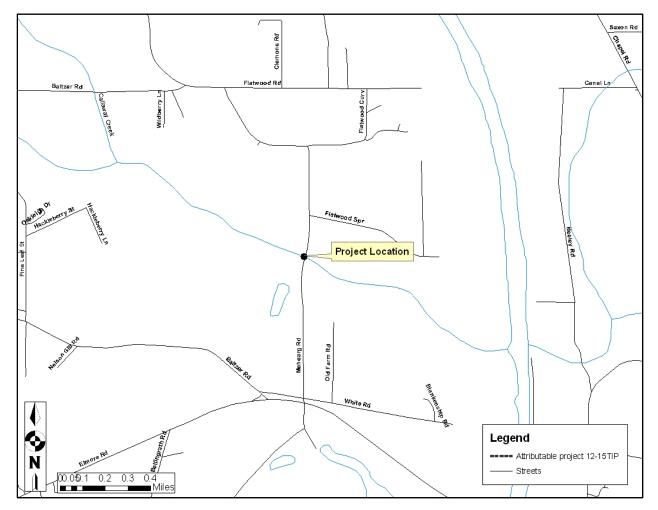
Location: Mehearg Rd over Callaway Creek (BIN# 7575)

Project Description: Bridge Replacement at Mehearg Rd over Callaway Creek (BIN# 7575)

Distance: 0.00 miles Funding Source: Surface Transportation Program Other Area (STPOA) Funds

| FEDERAL | | PROJECT | | | | | |
|---|--------------------|-----------------|--------------|-------------|-----------|-------------|--|
| PROJECT | PROJECT | START | FISCAL | FEDERAL | LOCAL | TOTAL | |
| NUMBER: | SCOPE: | DATE: | YEAR | FUNDS: | MATCH: | FUNDS: | |
| STPOA 2640() | CN | 3/27/2015 | FY15 | \$1,061,794 | \$265,449 | \$1,327,243 | |
| *This project is for a cost increase due to increased construction costs, the amount of increase is | | | | | | | |
| \$201 042 of which (| \$212 924 is fodor | al and \$79 200 | ic local mat | oh * | | | |

\$391,043 of which \$312,834 is federal and \$78,209 is local match.*



TIP Project Number: EC-20-AM Sponsor: Elmore Co Comm State Project Code: 100057542

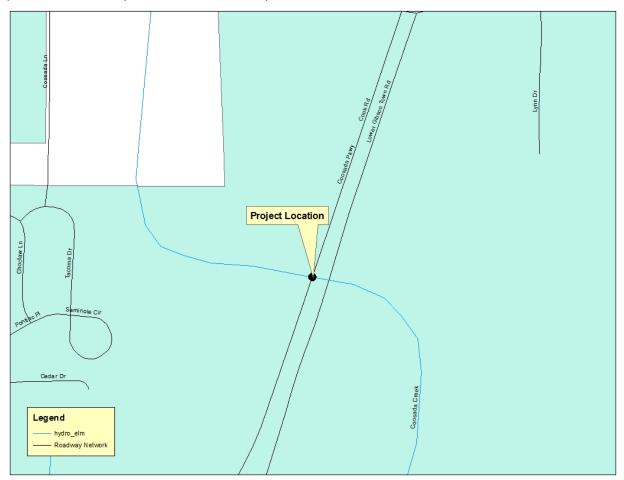
Functional Classification: Collector Bicycle Plan: No Pedestrian Plan: No

Location: Coosada Parkway at Coosada Creek (BIN# 4755)

Project Description: Bridge Replacement at Coosada Parkway at Coosada Creek (BIN# 4755)

Distance: 0.00 miles Funding Source: Surface Transportation Program Other Area (STPOA) Funds

| FEDERAL | | PROJECT | | | | | |
|--|---------|-----------|--------|-----------|-----------|-----------|--|
| PROJECT | PROJECT | START | FISCAL | FEDERAL | LOCAL | TOTAL | |
| NUMBER: | SCOPE: | DATE: | YEAR | FUNDS: | MATCH: | FUNDS: | |
| STPOA 7905() | CN | 5/30/2015 | FY15 | \$761,406 | \$190,351 | \$951,757 | |
| * This project is for a cost decrease based on the DOT engineers estimate, the amount of decrease is | | | | | | | |
| \$403,243 of which \$322,594 is federal and \$80,648 is local match.* | | | | | | | |



TIP Project Number: EC-20-AM

TIP Project Number: W-5-AM Sponsor: City of Wetumpka State Project Code: 100056089

Functional Classification: CollectorBicycle Plan: YesPedestrian Plan: Yes

Location: Company St from Logan St to E Bridge St and S Main St from E Bridge St to US-231

Project Description: Resurface and sidewalk improvements on Company St from Logan St to E Bridge St and S Main St from E Bridge St to US-231

Distance: **1.12 miles** Funding Source: **Surface Transportation Program Other Area** (STPOA) Funds

| STPOA 7905() | <u></u> | Authorized | FY12 | \$65.928 | \$16,483 | \$82.411 |
|--------------|---------|------------|--------|----------|----------|----------|
| NUMBER: | SCOPE: | DATE: | YEAR | FUNDS: | MATCH: | FUNDS: |
| PROJECT | PROJECT | START | FISCAL | FEDERAL | LOCAL | TOTAL |
| FEDERAL | | PROJECT | | | | |

* This project is for a cost increase due to change in scope of work from \$25,431 to \$82,411 the amount of increase is \$56,980 of which \$45,584 is federal and \$11,396 is local match.

